

# COPS: Planning, Field Operations, Logistics, and Data Management

#### Richard A. Dirks Joint Office for Science Support (JOSS) / UCAR

1<sup>st</sup> COPS Workshop

Hohenheim University, Stuttgart

13-14 September 2004



Meetings, documents, site selection/arrangements/preparation

Air traffic control coordination

\*Project Time Line

#### **Information Management**

\*Project field catalog

Collection--status, weather, accomplishments

Dissemination--plans, reports, flight tracks, preliminary data

Record--summary, browse tool

#### **Operations Management**

Mission selection, plan definition Mission execution, facility direction Field operations coordination and control center Mission evaluation, debriefing/reporting

#### **Data Management**

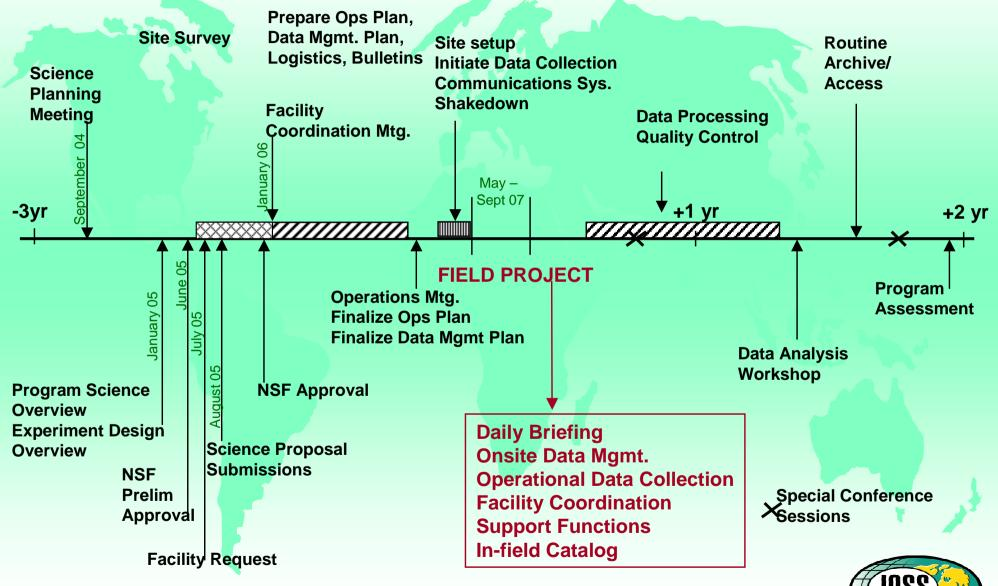
Data policy--sharing, access, Real-time data requirements Data processing/quality assurance Data archive/distribution (centers?) \*WMO Resolution 40 (Cg-XII)

#### Logistics (U.S. Participants+)



## **Field Program Timeline**

/UCAR





Meetings, documents, site selection/arrangements/preparation

Air traffic control coordination

\*Project Time Line

#### **Information Management**

\*Project field catalog

Collection--status, weather, accomplishments

Dissemination--plans, reports, flight tracks, preliminary data

Record--summary, browse tool

#### **Operations Management**

Mission selection, plan definition Mission execution, facility direction Field operations coordination and control center Mission evaluation, debriefing/reporting

#### **Data Management**

Data policy--sharing, access, Real-time data requirements Data processing/quality assurance Data archive/distribution (centers?) \*WMO Resolution 40 (Cg-XII)

#### Logistics (U.S. Participants+)





## JOSS FIELD CATALOGS (web based)

**Daily Mission Reports** 

**Operations Summary** 

**Status Reports** 

**Data Analysis Products** 

Authoring Tools



JOSS	IHOP 2	002 Fiel	d Catalog		



Project Dates: 13 May - 25 June 2002

This catalog is in POST FIELD SEASON MODE

Please see the Data Archive Master list for available datasets.

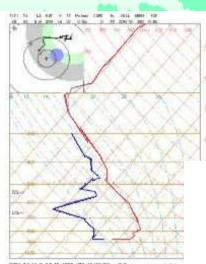


University Corporation for Atmospheric Research PO Box 3000 Boulder CO 80307 USA

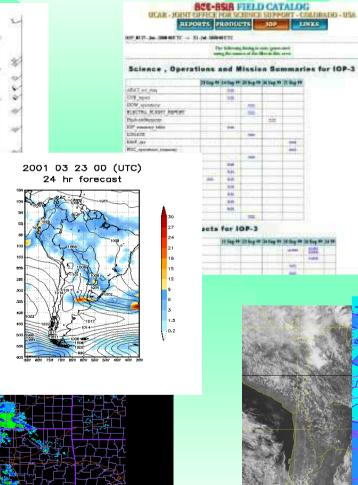


### **FIELD CATALOG SAMPLE PRODUCTS**

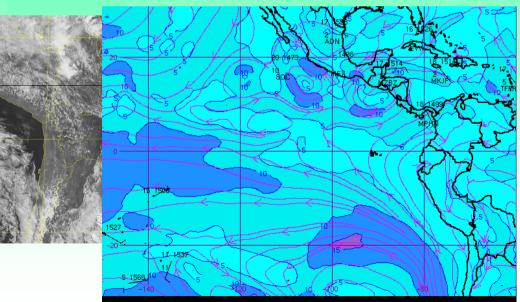
840-054

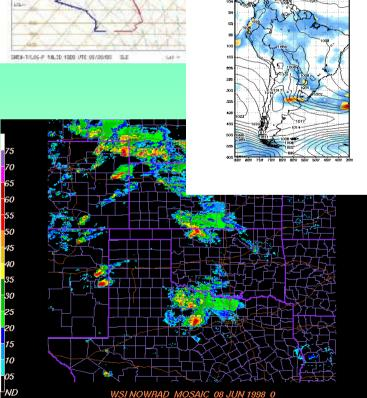


UCAR









50 MB Streamlines (NOGAP) IS0 MB Data (NOGAP)


## **IHOP\_2002 Field Catalog Statistics**

 Status Reports and Operations Summaries (700+ documents)
 Mission Related Reports and Products

LICAD

(31,000+ products/documents)•NOAA P-3, NRL P-3, Learjet, GBOS

- Near Real-Time Operational Image Products
  Satellite, Surface, Upper Air, Forecast and Model
  Over 120,000 files/images using 11.6 gigabytes
- Report Authoring and Submission Tools
- Product Ingest Tools: upload forms, email and ftp submissions, automated web downloading
- Composite flight track/satellite imagery
- Links to other project related real-time data sources



20 Box 3000 Boulder CO 80307 US/

**IHOP 2002 Field Catalog** 



Meetings, documents, site selection/arrangements/preparation

Air traffic control coordination

\*Project Time Line

#### **Information Management**

\*Project field catalog

Collection--status, weather, accomplishments

Dissemination--plans, reports, flight tracks, preliminary data

Record--summary, browse tool

#### **Operations Management**

Mission selection, plan definition Mission execution, facility direction Field operations coordination and control center Mission evaluation, debriefing/reporting

#### **Data Management**

Data policy--sharing, access, Real-time data requirements Data processing/quality assurance Data archive/distribution (centers?) \*WMO Resolution 40 (Cg-XII)

#### Logistics (U.S. Participants+)



## **RICO RDCC: Collaboration Tools**

RICO Internet Discussion Board



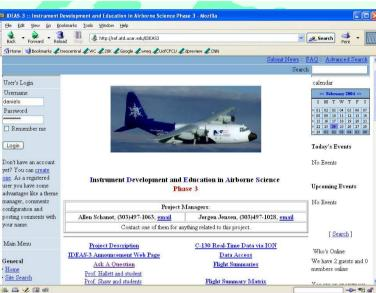
/UCAR







	1 2.0.206	daniels @ pinky.slashnet.org / +bamex (+)		- 11
	- Java start	r Dura Ge		0 aps., 12 tota
F	barra copa	r42- pay attention new wpt to overfly MPS 14.9/90.2 then reverse hdg		benevape
1		fin collecting the data to prepare the paper right now	100	Brights
1	N4281-	N42 is just reaching I on the spiral	133	burghiet.
		At least you got a small bow echo on 5/30.	10.0	onarth
8	n12rf-dizzy	CTCP VERSION		denints
ũ -		VERSION schut 1.8.9 Linux 2.4.20-pre5-ben0 [ppc/466Wite/SMP]	194	dram and
ii.		was keein happy with the coordination on the other storm		drapent
× .	Hart-deau	we've reached 0 degrees!! Accelerating descent to 5 m/s, its like freefalling!	121	departed
11		n42rf-dzzy is now known as n42rf-workaholix		dropsonde
		we've reached 5k ft, turning toward MIPS and climbing back to 15k ft	101	OR-NO
		n42-OK, then reverse and work back of line to -33.7N	184	NUMBER
		Grep loves the microphys data	101	mipä
		looks like the line is oriented NE-SW just across the Miss. River	133	
		will be over MIPS in about 5 minutes then turn 5 to find west side of line, then	100	
		parallel liste to SW	100	
			101	
ų.		PSDoc 6 now known as kermit!		
	Sector dia	convective line is pretty ragged, looks like two parallel NE-SW knes space by 5	100	
1		min	125	
				_
		dropassist has gait (Quit: ChatZilla 0.8.23 [Wogilla n: 1.3/20030312]		
			121	
		dropground)chatzika@brivgate.cust.gwest.net.has.joiried.+barnex	123	
			125	
			100	
			12	
			12	
	Carlos Provide de la	I would guess by about 022	1	
	barratsopa	12- )2z on the ground?	133	
1	1000		101	
		dropground) (-chatzila@vioaked.arar.edu) has joined +barnes	100	
গ	N4285-JRD	g4 as 42 h down	21	
			- 14	-





📑 start 🛛 🕫 🕼 📓 🕎 🖓 🗞 🔍 🌮 🥘 5 Mozila 🕞 🖻 RICO\_pre...

daniels-atd



iew <u>T</u> ools <u>W</u> indow	lp		•
sk ⊽ (20) spionde	V URL irc://slashnet/+barnex Topic <none></none>	Mode (none)	Users 5,0@,0+
ropsonde-ground1 ropsonde-ground2 adeanatd aniels-atd	<dropsonde-ground1> Only your t</dropsonde-ground1>	er the drop position u have a display of the WMI data stream in the o track and flight-level winds. We don't have son de Lea's data system is sent to Boulder and then	e data.
	<macleanatd> It contains a drop <macleanatd> I guess someone !</macleanatd></macleanatd>	counter, and other aircraft parameters: temp, alt there needs to incorporate it into a Zebra display	itude, lat, long, dew point, etc.
	CTCP version repl		r. 96; en-US; nr.1.2.1) Gecko/20021130]* from macleanato
	<dropassist> yes, at 21:20:35 <dropasside-ground2> Okay. Tha <dropassist> we are going to dr</dropassist></dropasside-ground2></dropassist>		
	<dropsonde-ground2>Are you sti <macleanatd> I see a GPS alt of <dropassist> at about 40,000</dropassist></macleanatd></dropsonde-ground2>		_
	<macleanatd> No I'm using Splus</macleanatd>	are you using Zebra to view that information? s and also looking directly at the netcdf files	
	<dropassist> the third was drop <dropsonde-ground2> Another qu <macleanatd> No they look clean</macleanatd></dropsonde-ground2></dropassist>	estion for Gordon did you see any fluctuation	s/glitches on second and third drops?
	<dropsonde-ground2>thanks</dropsonde-ground2>	till the third one touch the ground.	
shnet +bamex [	<macleanatd> Errol: do vou wan</macleanatd>	nt to trv sending a D file down?	

/ 🕫 🛛 🖞 📢 🛿 🖉 🍕 🕼 🗐 📶







## **JOSS DATA SERVICES**

- Data Questionnaire
- Data Management Plan
- Real-time Data Ingest
- Field Operations Catalog
- Data Processing/Data Quality Assurance
- Interactive Data Archive and Distribution (CODIAC)
- Special Media Products and Services





### JOSS DATA MANAGEMENT TOOLS

### **JOSS Field Catalog**

In-field tool to ingest and display operational and preliminary research data and project documentation for making real-time decisions and evaluating project progress

#### **Features:**

- Daily Mission Reports
- Operations Summary
- Facility Status Reports
- Data Analysis Products
- Authoring Tools
- Web-based access

#### JOSS Data System (CODIAC)

Primary means for all project scientists and researchers to browse and retrieve data from any JOSS-supported projects

#### **Features:**

- Long-term field project data archival and distribution
- Interactive data browsing, subsetting, and format translation
- Web-based access
- Value-added datasets
- Data documentation





The World Meteorological Organization (WMO) Resolutions 40 and 25 (adopted by the XII Congress on 26 October 1995)

"As a fundamental principle of the World Meteorological Organization (WMO), and in consonance with the expanding requirements for its scientific and technical expertise, the WMO commits itself to broadening and enhancing the free and unrestricted international exchange of meteorological and related data and products".



Meetings, documents, site selection/arrangements/preparation

Air traffic control coordination

\*Project Time Line

#### **Information Management**

\*Project field catalog

Collection--status, weather, accomplishments

Dissemination--plans, reports, flight tracks, preliminary data

Record--summary, browse tool

#### **Operations Management**

Mission selection, plan definition Mission execution, facility direction Field operations coordination and control center Mission evaluation, debriefing/reporting

#### **Data Management**

Data policy--sharing, access, Real-time data requirements Data processing/quality assurance Data archive/distribution (centers?) \*WMO Resolution 40 (Cg-XII)

#### Logistics (U.S. Participants+)



